SERICAENERGY

Serica Energy plc 2014 AGM

Chief Operating Officer's Review

26th June 2014

Disclaimer



The information presented herein is subject to amendment and has not been independently verified. Serica Energy plc ("Serica") does not represent that the information and opinions contained herein are necessarily adequate or accurate and no liability is accepted for any errors or omissions.

This presentation contains forward-looking statements, corporate plans and strategies which are based upon Serica's internal projections, assumptions, expectations or beliefs concerning such matters as the company's future operational, financial and strategic performance, prospective resources, operational timing, costs and finances. Such forward-looking statements are subject to significant risks and uncertainties which may result in Serica's actual performance, results and accomplishments being materially different to those projected in such statements.

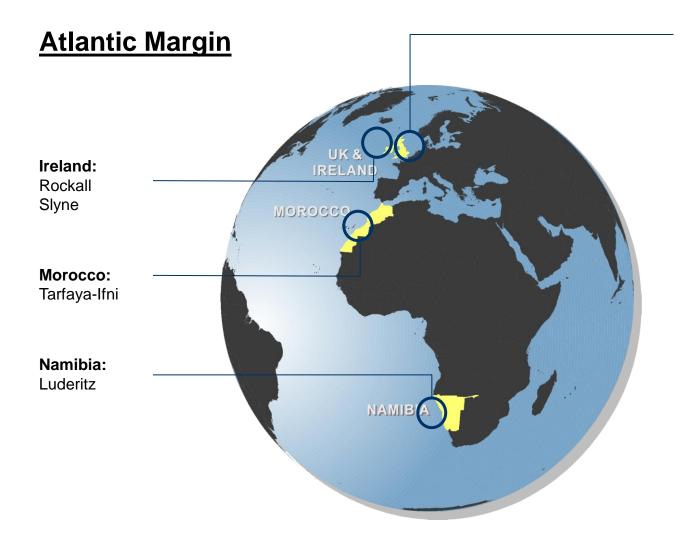
Factors that may cause actual results, performances or achievements to differ from expectations expressed herein include, but are not limited to, regulatory changes, future levels of supply and demand, pricing, weather, wars, acts of terrorism, financial markets, competitor activity and other changes of conditions under which the company is obliged to operate.

Serica undertakes no obligation to revise any such forward-looking statements to reflect any changes in Serica's expectations with regard to such statements or any change in circumstances or events.

This presentation and its appendix are not for publication, release or distribution directly or indirectly, in nor should they be taken or transmitted, directly or indirectly into, the United States, Australia, Canada, Japan or South Africa or any other jurisdictions where to do so would constitute a violation of the relevant laws of such jurisdictions. This presentation may not be reproduced, redistributed or disclosed in any way in whole or in part to any other person without the prior written consent of the Company.

Resource disclosure in this presentation has, except where noted, been prepared by the operators of projects in which Serica Energy plc ("Serica") has an interest and has not been prepared in accordance with National Instrument 51-101 Standards of Disclosure for Oil and Gas Activities ("NI 51-101"). Readers are cautioned that the disclosure herein and in the appendix may not be equivalent to NI-51-101-compliant disclosure.

This presentation is not an offer to sell or a solicitation of an offer to buy or acquire, securities of Serica in any jurisdiction or an inducement or an invitation to enter into investment activity. No part of the presentation, nor the fact of its distribution, should form the basis of, or be relied upon in connection with, any contract or commitment or investment decision whatsoever.



UK/Norway

UK Central North Sea

- Exploration
- Development
- Production

UK Southern North Sea

Exploration

UK East Irish Sea

Exploration

Norwegian North Sea

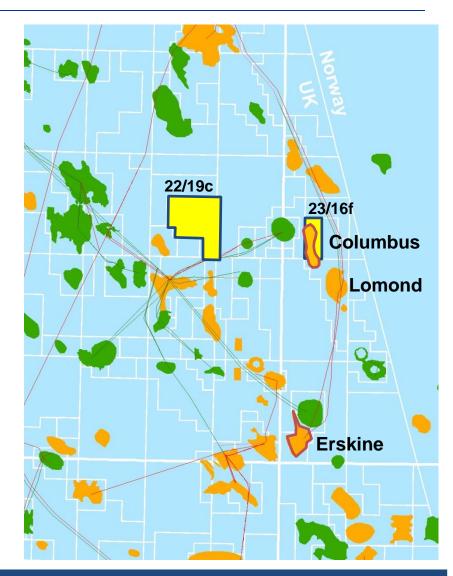
 Financial Interest in Field Development

UK Central North Sea



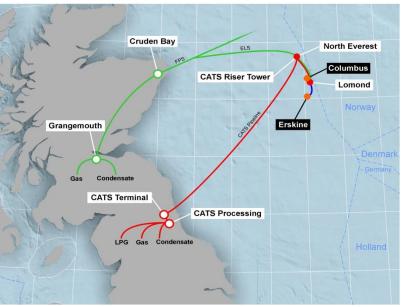
UK Central North Sea

- The UK Central North Sea is becoming the hub of Serica's UK activity
- The acquisition of the Erskine asset complements and enhances our existing portfolio
- The Erskine field produces through the Lomond facilities which lie close to the Columbus field
- Lomond remains one of the preferred development options for Columbus.
 Securing an interest in Erskine will assist us in our ongoing efforts to bring Columbus on to production
- In block 22/19c the exploration prospects are HPHT ("High Pressure, High Temperature"), and are geologically similar to the Erskine field, which is also HPHT



Erskine Field

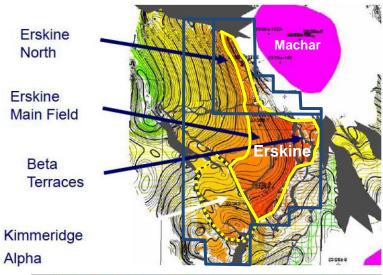


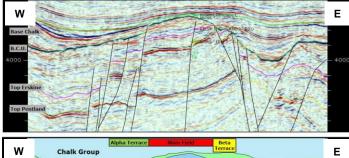


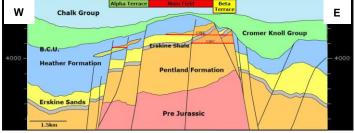
- Discovered by BP in 1981
- First HPHT field developed in UK
- Rich gas/condensate field
- Five producing wells
- Developed using a stand-alone, normally unattended wellhead platform with gas processing and export via Lomond, Everest and CATS, oil via FPS
- First production: 1997
- Current Partners
 - Chevron (Operator) 50%
 - BG 32%
 - BP/Serica 18%

Erskine Reservoir

SERICAENERGY





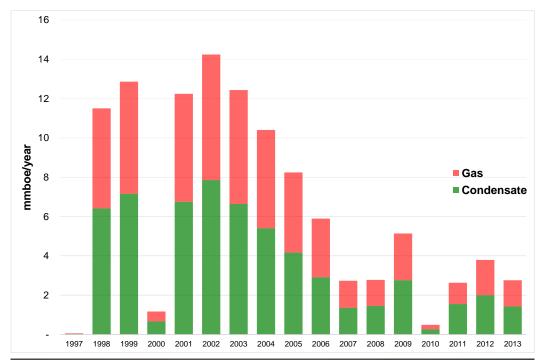


- Reserves contained in three separate
 Jurassic HPHT reservoirs
 - Erskine Sandstone
 - Heather Sandstone
 - Pentland Sandstone
- Three main structural blocks
- Produced Reserves: ~120mmboe (gross)*
- Remaining Reserves: 20mmboe (gross)**
- Remaining reserves: 3.6mmoe (net to BP/Serica)

*DECC figures
**Serica internal estimate

Erskine Production

SERICAENERGY





- First Erskine production in late 1997
- Several incidents have restricted production
 - 2000 pipeline rupture
 - 2007/8 dropped anchor and stuck pig
 - 2010 platform fire
- Most recently production has been limited by poor availability of the Lomond processing facilities
- A 2014/15 maintenance programme is designed to address these issues and improve Lomond availability
- Serica internal estimate is 1,234boe/d (net) production in 2014
- Improved production rates are forecast post 2014/15 maintenance programme

Infrastructure issues being addressed in order to improve production rates

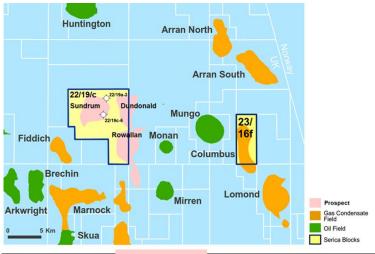
Erskine Transaction

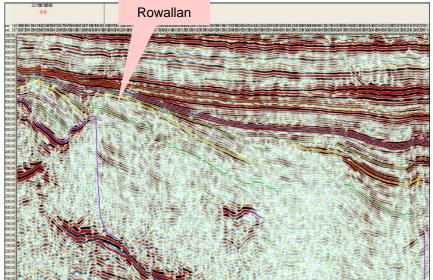


- Acquired 18% interest in UK blocks 23/26a (Area B) and 23/26b (Area B) containing the Erskine Field from BP
- Increases Serica's 2P reserves from estimated 5.2mmboe to 8.8mmboe
- Consideration of \$11.1 million in cash plus 27 million new Ordinary Shares in Serica subject to working capital adjustments
- Estimated decommissioning costs to be met by BP
- Effective date of 1 January 2014, working capital adjustments can reduce cash or share consideration (to minimum of 13.5 million new Ordinary Shares)
- Cash element of the consideration is met entirely from Serica's existing cash reserves
- Tax efficient transaction sheltering post completion revenues
- Conditional on partner consent and DECC approval

Block 22/19c







Seismic Line across Rowallan Prospect

- Serica 15%, ENI 50% (Operator), JX Nippon 35%
- Three significant structural HPHT prospects at Jurassic (Pentland Sandstone) & Triassic levels, with similarities to Erskine Field
- Well planned for Rowallan prospect in early 2016 (Serica fully carried)
- NSAI independent best estimate of 95mmboe gross contingent resources for combined Jurassic and Triassic Rowallan prospect

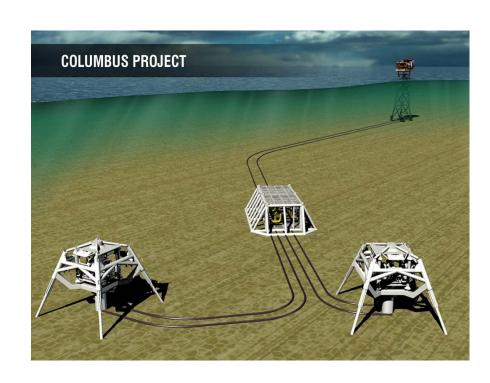
seismic section courtesy JX Nippon

Columbus



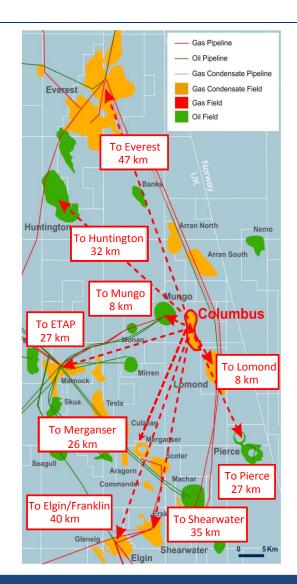
Columbus Field

- Lomond platform is located less than 8km from Columbus and has available spare processing capacity
- Lomond (and Erskine) economics are improved by Columbus revenue stream
- There are no major technical obstacles to prevent a Columbus sub sea tie-back to Lomond
- The Lomond operator has provided the Columbus owners with a commercial proposal for the transportation and processing of Columbus production
- This proposal does not currently meet the requirement for proportionate equity returns between field owner and infrastructure owner



Potential Alternative Offtake Routes

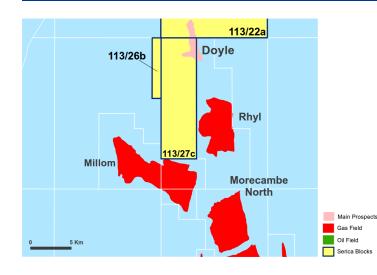
- Lomond provides the closest access to processing capacity and has always been the preferred off-take route
- Acquiring an interest in Erskine provides access to Lomond facilities
- Several off-take routes exist in the area, in addition to Lomond
- Discussions with other infrastructure owners indicate that processing capacity is available



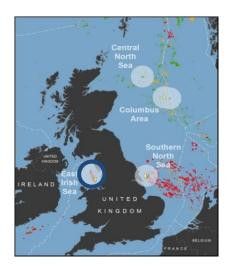
UK Exploration



UK East Irish Sea

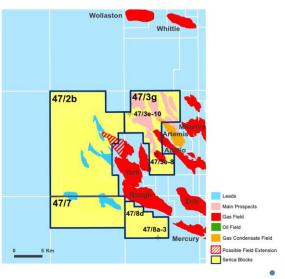


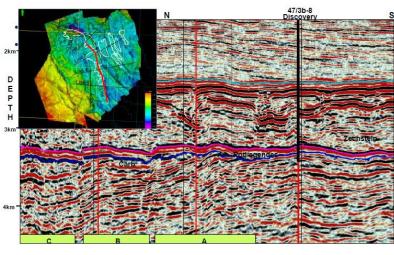
- Blocks 113/26b & 27c
- Block 113/22a awarded December 2013
- Serica interest 20%, Centrica operator
- Farm-out to Centrica recently agreed
- Doyle Prospect: fault/dip closed structure with Triassic Sherwood Sandstone reservoir
- Site survey completed and prospect is ready to drill
- Serica carried on cost of exploration well (capped at £11mm)
- Export route via Rhyl Discovery
- Rig contracted for H1 2015 well



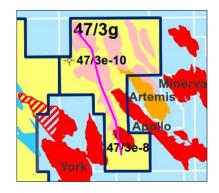
UK Southern North Sea

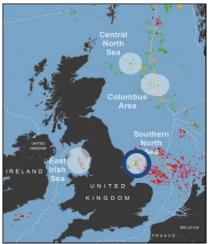
SERICAENERGY





Depth seismic line through Prospects A, B & C

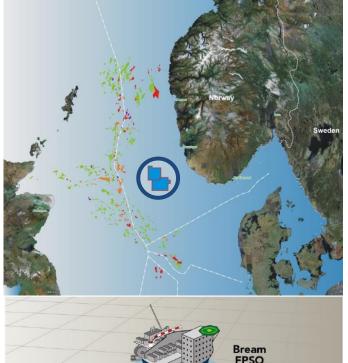




- Serica WI 37.5%: operator Centrica
- 3D seismic survey acquisition completed June 2013
- Next to the producing York Gas Field
- Low cost developments for York analogue Rotliegendes gas prospects
- Exploration upside in Carboniferous
- Prospects are being re-mapped with new 3D seismic data
- Rig contracted for well planned in Q4 2015

Norway: Bream Field

- Bream is a Jurassic oil field in the Norwegian Egersund Basin
- Serica sold its interest in 2008 and is due a cash payment on commencement of production
- Recent activity has seen:
 - Operator Premier increase its interest
 - KUFPEC join the joint venture
 - Tullow join the joint venture
- In May Premier indicated plans for a 2014 partner sanction decision



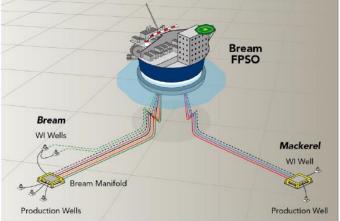



Figure courtesy of Premier

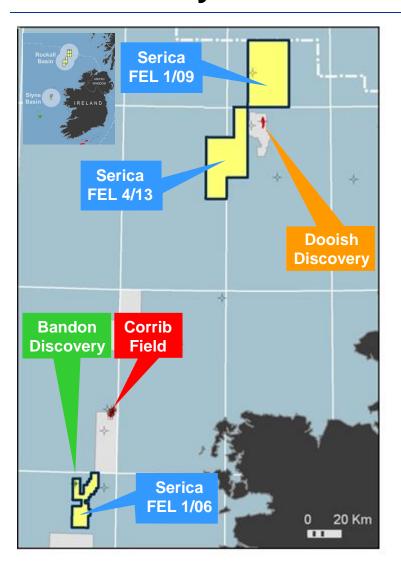
Ireland





Serica Ireland Rockall & Slyne Basin Licences

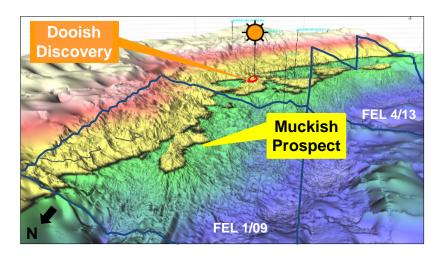


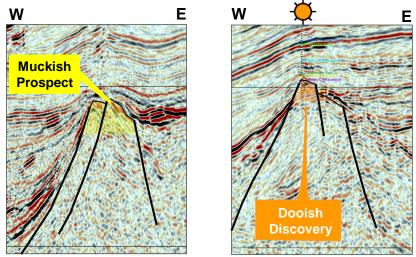


- Large structural prospects close to proven oil and gas discoveries
- New work has identified potentially significant Cretaceous stratigraphic upside in Rockall Basin
- Shared geology with prospective UK and Norwegian Atlantic margins
- Rockall Basin Licences FEL 1/09 & 4/13 operated by Serica (100%)
- Slyne Basin Licence FEL 1/06 operated by Serica (50%) in partnership with RWE
- Both licences covered by high-quality 3D seismic data

Serica Ireland Rockall Basin Licences

SERICAENERGY





Muckish Prospect compared with Dooish Discovery (same-scale seismic sections)

 Muckish Prospect: large tilted fault block mapped on 3D seismic data, which closely resembles the nearby Dooish gascondensate discovery

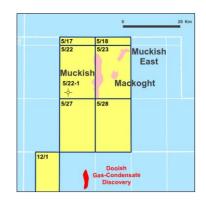
Muckish P₅₀ resource potential of 85 mmbbls

+ 1.3 tcf *

Additional P₅₀ upside:
 Midleton Prospect
 94 mmbls+ 1.4 Tcf *

* Resource estimates are based on Serica in-house latest interpretation of 3D seismic data

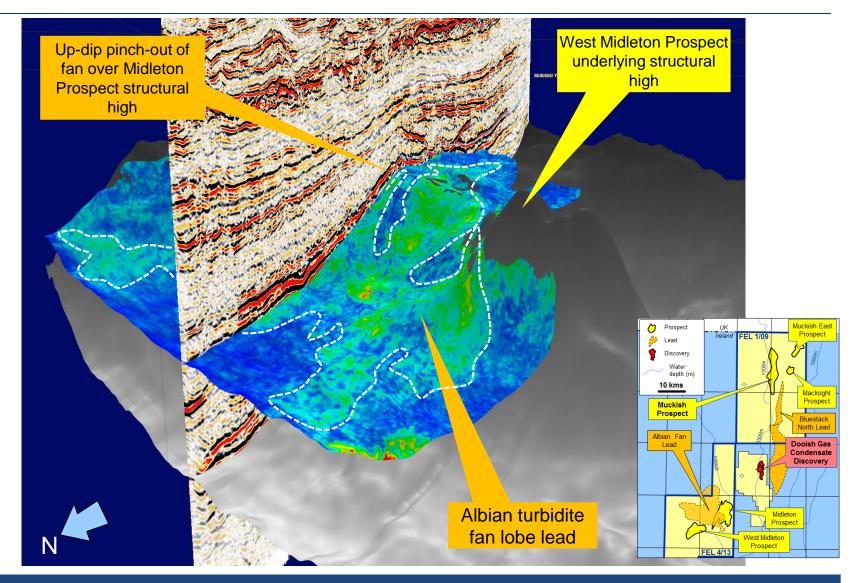






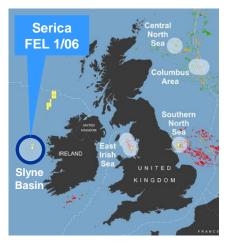
Lower Cretaceous Stratigraphic Upside in Rockall



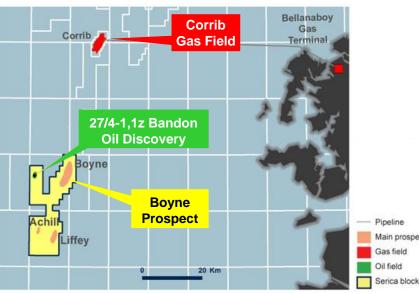


Serica Ireland Slyne Basin Licence



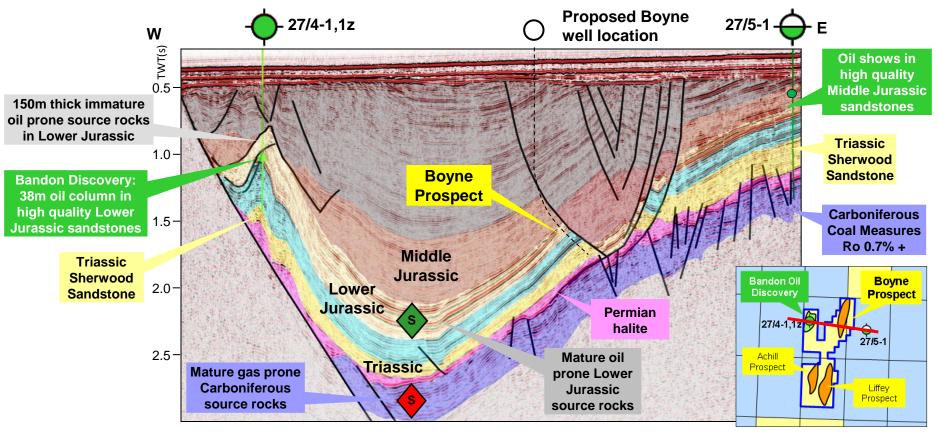






- Low risk exploration, Slyne Basin, west of Ireland
- FEL 1/06 operated by Serica (50%) in partnership with RWE
- Water depth ~200m
- Proven oil on block (27/4-1,1z Bandon Oil Discovery, 38m oil column)
- Nearby commercial gas field (Corrib)
- Good quality Lower Jurassic and Triassic reservoir sandstones
- Boyne, Liffey & Achill prospects clearly defined on 3D seismic data
- Exploration upside in the event of Boyne success

Slyne Basin Petroleum System Two Proven Plays



- Lower Jurassic reservoir sandstones sourced by Lower Jurassic oil shales
- Proven by the Bandon Oil Discovery 27/4-1,1z
- Triassic reservoir sandstones sourced by Carboniferous coals
- Proven by the Corrib Field 40 kms to north

Farm Out Progress



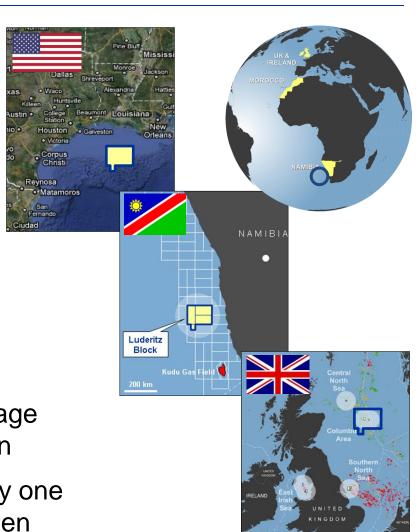
- Government commissioned Wood Mackenzie report into fiscal regime
- This had a delaying effect on the farm out market
- Results of review announced on June 18th
 - "...a maximum rate of 55% applying in the case of new licences, compared with a maximum rate of 40% under the current fiscal regime"
- Critically the recommendations do not apply to existing licences
- Partnering process continues with interested parties

Namibia



Why Namibia?

- Highly under-explored but prospective continental margin
- Several proven hydrocarbon systems including recent oil discovery
- Close to large markets
- Stable democracy
- Favourable fiscal terms
- Business language is English
- Serica has very large 17,384 km² acreage holding within the central Luderitz Basin
- Luderitz blocks equate to approximately one third of the size of the UK Central Graben



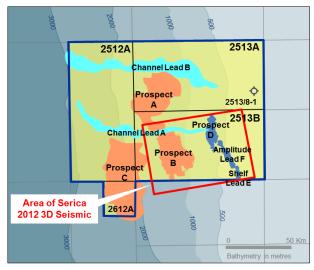
Serica Namibia Introduction

SERICAENERGY

- Serica 85% (operator) NAMCOR (10%) & IEPL (5%)
- Water depth 500 2000 m
- 4,176 km² 3D seismic data acquired in 2012
- Multiple Lower Cretaceous structural prospects with billion-barrel oil potential
- Further prospects at shallower levels, within canyon-channel turbidite systems and along the shelf edge
- Prospect B carbonate platform mapped on 3D seismic and highgraded for drilling
- Farm-out process underway with closing date in Q3 2014

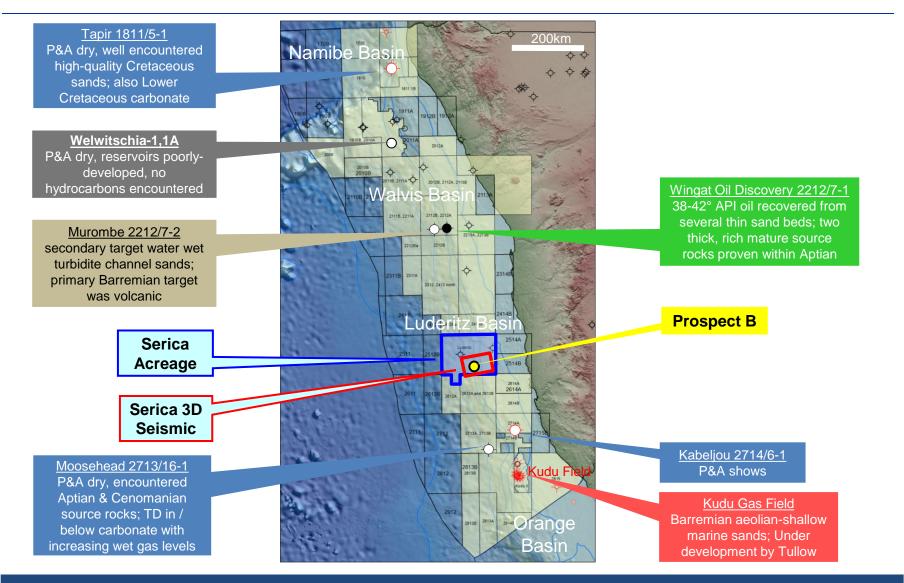
Prospect outlines based upon Serica final mapping April 2014





Namibia Recent Exploration History 2012 to Present Day

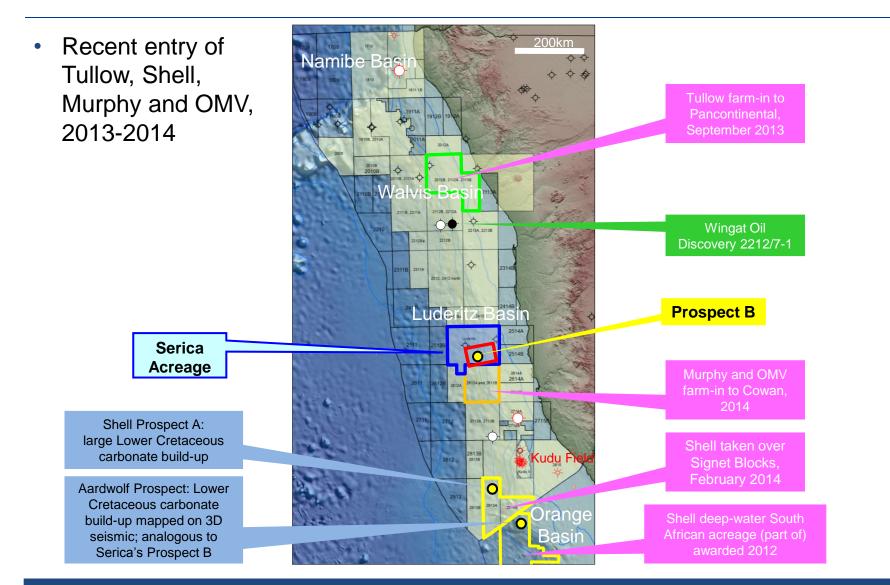
SERICAENERGY



Drilling has proven all elements of a working hydrocarbon system

Namibia Recent Farm-in Activity

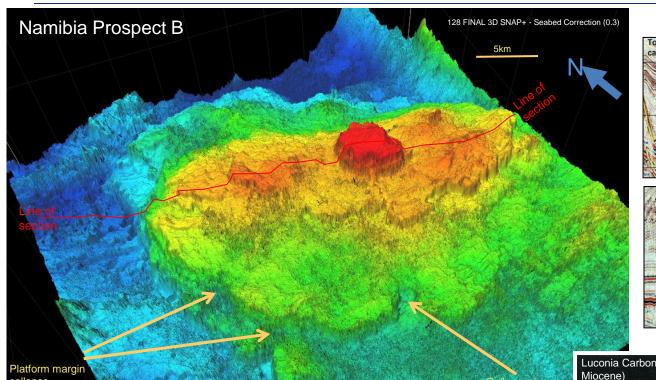
SERICAENERGY

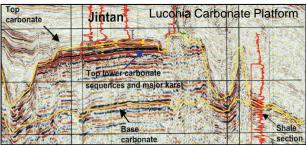



Namibia continues to attract significant farm-in interest

Prospect B, Barremian Carbonate (3D Depth Perspective)

SERICAENERGY







- Giant Lower Cretaceous structural prospect
- 700 km² maximum areal closure and 300 m relief
- Similarities to known carbonate reservoirs worldwide

Luconia Carbonate Platform (Oligo-Mi)
Miocene)
Jintan
Intraplatform faulting
with rotation, partially upthrown
Jin-2
Jin-1
Jin-1

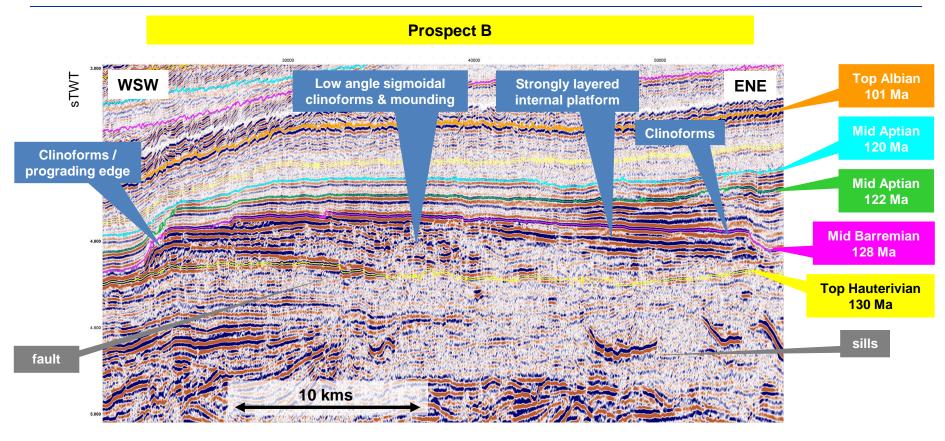
MI-East

Approxima
te line of
Sections
Platform margin collapse

Prospect B Seismic Character

(Inline 4400 flattened on 0.25 * seabed)



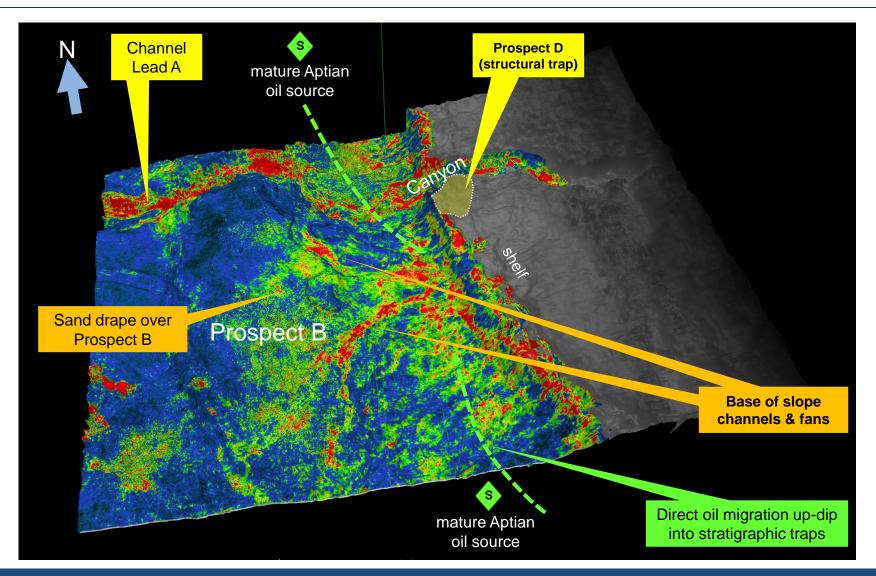


- Distinctive back-stepping, clinoforms, mounding, layering and evidence of hydrothermal activity
- Microbial and/or chemogenic carbonate reservoir model
- Potential analogues with Lower Cretaceous discoveries offshore Brazil and Angola

Prospect B: seismic character consistent with carbonate reservoir


Stratigraphic Upside above Prospect B


SERICAENERGY



Significant upside above and adjacent to Prospect B

Namibia Prospect B Conclusions





Prospect B Depth Perspective - Top Barremian 128 Ma

- Multiple Lower Cretaceous structural prospects with billion-barrel oil potential
- Prospect B: giant structure mapped on high-quality 3D seismic
- Seismic character consistent with a carbonate platform
- Further prospects at shallower levels, within canyon-channel turbidite systems and along the shelf edge
- Farm-out process underway with closing date in Q3 2014

Prospect B	P ₉₀	P ₅₀	P ₁₀	
Resources *	(low)	(best)	(high)	
NSAI, Sept. 2013	138	622	2810	mmbbls

^{*} Resource estimate based on NSAI September 2013 interpretation of 3D seismic data. There is no certainty that any portion of the resources will be discovered. If discovered, there is no certainty that it will be commercially viable to produce any portion of the resources. NI 51-101 compliant.

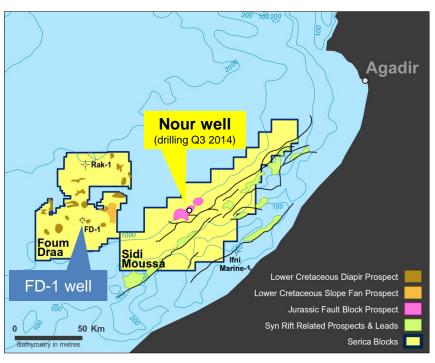
Morocco



Serica Morocco Foum Draa & Sidi Moussa Licences

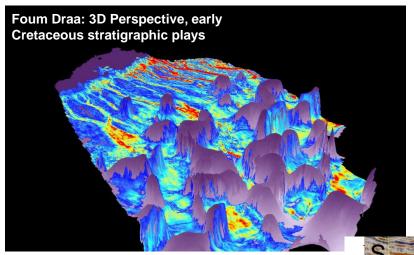
- Highly prospective frontier area with recent upsurge in exploration activity
- Licences covered by high-quality 3D seismic
- Operated by large, reputable exploration companies:
 - Foum Draa operated by Cairn (Serica 8.33%)
 - Sidi Moussa operated by Genel (Serica 5%)
- Fig Prospect drilled by FD-1 well, Q4 2013, P&A dry
- Nour Prospect to be drilled Q3 2014





Foum Draa Licence: The Fig Prospect

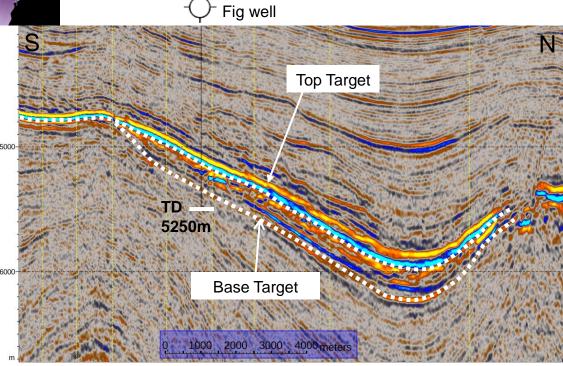




- Fig Prospect was an early Cretaceous / latest Jurassic high-amplitude feature interpreted as a turbidite channel stratigraphic play
- Well reached TD December 2013
- P&A Upper Jurassic 5250m

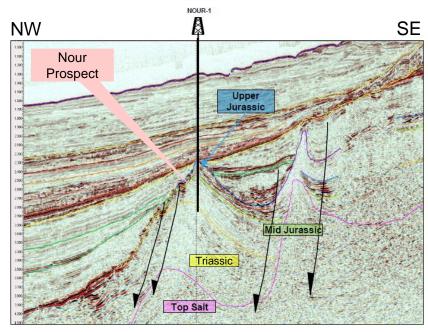
 The well did not encounter clastic reservoirs

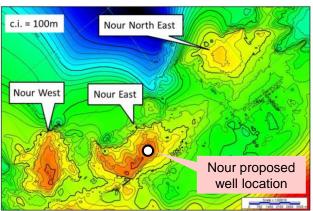
Gas shows with C₁ to C₅ indications suggests a deeper working hydrocarbon system



Sidi Moussa Licence: The Nour Prospect








Depth Map, Top Upper Jurassic

- Well scheduled for Q3 2014
- Serica has 5% (capped) carried interest
- Three plays:
 - Upper Jurassic carbonate reef play analogous to Cap Juby oil discovery
 - Middle Jurassic oolitic shoals play
 - Deeper Triassic sandstones
- Nour-1 water depth 980m
 - Top Upper Jurassic reservoir:1936mTVDSS
 - Top Middle Jurassic reservoir: 2110mTVDSS
- Nour well targeting 300mmbbls gross unrisked resources*

^{*} Resource estimate quoted by Genel (May 2014)

Finance



Financial Highlights 2013



- Successful financing in November 2013 raised gross \$19.5mm
- End year cash balances \$26.1mm, no debt; cash of \$20mm at 31 May 2014
- Existing resources cover 2014/15 work programme and commitments
- UK tax losses of \$175.0mm available for offset against future taxable income
- Loss for the year of \$5.1mm (2012: loss \$16.4mm incl. Spaniards well \$8.8mm)
- Kambuna production ceased in July 2013, Erskine acquisition brings new revenue
- Strategic options to fund future growth include:
 - Realisation of asset value through farm-out or sale
 - Corporate transactions
 - Debt for future production acquisitions

Capital Raising November 2013



- Placing and Open Offer successfully concluded in November 2013 raising gross proceeds of US\$19.5 million
- First capital raise since January 2008
- 67,408,729 new Ordinary shares admitted to AIM on 15 November 2013
- Raised at small discount of 1.4% to relevant mid-market price
- Strong support from existing and new shareholders
- Provides funding to meet exploration programme from 1H 2014 and to support further business growth
- Provides platform to bring projects to maturity, to optimise and ultimately realise value across the portfolio

Future Commitments and Outlook



- Current programme through 2014/2015 fully funded through 2013 equity raise
- Forward exploration well programme includes:
 - Sidi Moussa 2H 2014 (capped carry)
 - Doyle prospect 2015 (capped carry)
 - Block 22/19c 2015/6 (full carry)
 - Wells in Namibia and Ireland contingent on successful partnering process
- Tax losses shelter Erskine net revenues and offer competitive advantage for further revenue acquisitions in UKCS
- Erskine provides immediate and long term production and cash flow:
 - Serica estimates field life at least to 2020
 - 1,234 boed net 2014
 - Significant expected increased performance post Lomond refurbishment